

# **PLANNING AND ZONING**

### **Cerro Gordo County Courthouse**

220 N Washington Ave Mason City, IA 50401-3254 cgcounty.org/planning (641) 421-3075 (641) 421-3110 plz@cgcounty.org

# SPECIAL EXCEPTION STAFF REPORT FOLLOW UP REPORT

**SUMMARY OF REQUEST** 

<u>Case No.</u>: 22-26 <u>Hearing Date</u>: February 28, 2023

**<u>Staff Contact</u>**: John Robbins, Planning and Zoning Administrator

<u>Applicant</u> <u>Owner</u>

Jacob R. Kopriva

471 North Shore Drive, Unit B

Clear Lake, IA 50428

Jacob R. Kopriva

1713 Main Avenue

Clear Lake, IA 50428

**Property Address:** 5028 Clark Street

Brief Legal Description: Lot 20, Block 8, Crane and Hills

**Zoning:** R-3 Single Family Residential

SPECIAL EXCEPTION REQUEST*			
Structure	Request(s)	Requirement(s)	
House	3' east side yard setback	6' side yard setback (11.6-B)	
	3' west side yard setback	Same	
	20' rear yard setback	30' rear yard setback (11.6-C)	

The Board considered the applicant's (Kopriva) request at its November 29, 2022 meeting. The original staff report is included in your packet, so please review to reacquaint yourself with the case. The overall analysis of the request is unchanged. From the original report:

The applicant (Kopriva) proposes to construct a 24'x50' house (See Figures 1 & 2). The property currently has no buildings on it. There was a well house previously that was removed within the last 12 months. There is a well that serves properties as highlighted in the aerial photo with applicable parcels highlighted, titled "Well service properties" (See Figure 3). There is an existing established water line easement for the highlighted properties.

At the November hearing, the Board had concerns regarding the questions of access to the existing well, as the only feasible way to access the well for potential maintenance with a truck or trailer would be from the northeast corner of the lot which would require crossing a portion of the adjacent property to east at 5036 Clark Street once a new house is constructed. The Board tabled the request with instructions to Kopriva to address the uncertainly of legal access to the well and to have the well assessed by a licensed well servicer.

Kopriva has addressed both items. An easement agreement has been reached with the owners of the adjacent property to the east at 5036 Clark Street. A copy of the unexecuted agreement is included in your packet. Signatures are being gathered at the time of the writing of this report. This should address the question of legal access to the well for maintenance.

Kopriva had the condition of the well assessed by Mark Vanderploeg of North Iowa Water Company in Clear Lake. Mr. Vanderploeg recommends that the pump, wire, and pipe of the well be replaced prior to construction of the proposed house to reduce the need for immediate maintenance in the future. A copy of the Mr. Vanderploeg's recommendations are included in your packet.

The conclusions of the original staff report from the November hearing remains unchanged regarding the standards of review for the requested special exceptions. In staff's opinion, the standards of review for the requested special exception appear to be met. If the Board is satisfied that Kopriva has fulfilled the actions instructed, the Board would be justified to approve the request.

The access easement, once executed, will address questions of legal access to the well. The well assessment also gives some clear recommendations on minimizing the need for future maintenance of the well, at least in the near-term. Staff recommends approval, subject to the conditions of the recommended motion below.

#### **BOARD DECISION**

The Board of Adjustment may consider the following alternatives:

#### <u>Alternatives</u>

- 1. Grant the requested special exception subject to any condition as deemed necessary by the Board.
- 2. Grant relief less or different from the requested special exception.
- 3. Deny the requested special exception.

The following motions are provided for the Board's consideration:

#### Provided motion of approval (recommended):

- I move to adopt the staff report as the Board's findings and to approve the special exception as requested by Jake Kopriva, subject to the following conditions:
  - 1. All construction shall comply with the site plan submitted with the application.
  - 2. No construction shall begin until a Zoning Permit has been issued by the Planning and Zoning Office.
  - 3. Kopriva shall complete all improvements to the onsite well as recommended in the letter, dated December 13, 2022, from Mark VanderPloeg of the North Iowa Water Company prior to the issuance of a Zoning Permit for the house.
  - 4. Kopriva shall have the access easement agreement with the owners of the property at 5036 Clark Street executed and recorded in the office of the Cerro Gordo County Recorder prior to the issuance of a Zoning Permit for the house.

#### **Provided motion of denial:**

 I move to adopt the staff report as the Board's findings and to deny the special exception as requested by Jake Kopriva for the following reasons: [STATE REASONS FOR DENIAL]

#### **EXHIBITS**

• Exhibit 1: Copy of unexecuted access easement agreement

Exhibit 2: Well assessmentExhibit 3: Original staff report

• Exhibit 4: Figures

• Exhibit 5: Special Exception Application

Exhibit 6: Site plan
Exhibit 7: Floor plan
Exhibit 8: Plat of survey

• Exhibit 9: "Well service properties" and waterline map

• Exhibit 10: Aerial photo of site

Prepared by and return to:

Shelby A. Webb, Laird Law Firm, P.L.C., 11 Fourth Street N.E., P.O. Box 1567, Mason City, Iowa 50402-1567, Telephone: 641-423-5154, Fax: 641-423-5310, Email:

swebb@lairdlawfirm.com

#### ACCESS EASEMENT REGARDING

TRACT A LOT TWENTY (20) IN BLOCK EIGHT (8), CRANE & HILLS

FIRST ADDITION TO OAKWOOD PARK, CLEAR LAKE, IOWA

TRACT B LOTS TWENTY-ONE (21) AND TWENTY-TWO (22) IN BLOCK

EIGHT (8) IN CRANE & HILL'S FIRST ADDITION TO

OAKWOOD PARK, CLEAR LAKE, IOWA

1. **Parties Identified.** This Agreement is executed by:

"Kopriva"

Jacob R. Kopriva and Holly A. Kopriva, a married

couple;

and

"5036"

5036 Clark St, LLC, an Iowa limited liability company.

2. **Properties Identified.** Kopriva owns Tract A and 5036 owns Tract B.

Tract A and Tract B are adjacent lots with Tract A laying west of Tract B.

3. <u>Background</u>. There exists a well on Tract A for the benefit of Tract A and other parcels. Kopriva intends to improve Tract A with a dwelling.

Once Tract A is improved, access to the well for future repair, maintenance, and replacement may need to come through Tract B.

#### 4. Access Easement Across Tract B.

A. 5036 grants, conveys, creates, and establishes a non-exclusive easement across the North fifteen (15) feet of the West thirty (30) feet of Tract B to provide access to Tract A upon the terms that follow.

- B. The easement will be used for the benefit of Tract A for purposes of ingress and egress for vehicular traffic including machinery and equipment to service the well on Tract A.
- C. No person shall use the easement for any purpose which restricts or inhibits the right or privilege of others to its use or for any purpose which impairs the ability of a party to have full access to such party's property or the improvements located upon such party's property.
- D. No person shall allow a vehicle or other object to stand upon or be parked in such a fashion as to deny access.
- E. No party shall install a fence or a gate along or within the area of the easement which will impair or inhibit the use of the easement.
- 5. Status Quo. After any entry on to Tract B for ingress or egress or the performance of any work, Tract B shall be put back into the condition that existed prior to such entry.
- 6. Obligations to Deal Fairly. There is imposed upon the owners of the Tracts an obligation to deal fairly and in good faith with one another.
- 7. Nature of Easement. The easement created by this agreement is permanent and perpetual and is a covenant running with the land.
- 8. **Binding Effect.** This agreement is binding upon and inures to the benefit of successors and assigns.
  - 9. <u>Captions</u>. Captions are for convenience and shall not affect interpretation.
  - 10. Governing Law. This agreement shall be governed by the laws of Iowa.
- 11. <u>Waiver</u>. A waiver of any breach shall not be considered to be a waiver of any other or subsequent breach.
- 12. <u>Counterpart Signature Pages</u>. This Agreement is executed upon a separate signature page which contains the notary acknowledgment.

R:\Arthur\realestate\easement\access,kopriva.1-31-23.doc

01-31-2023

# SEPARATE SIGNATURE PAGE OF 5036 CLARK ST, LLC TO ACCESS EASEMENT AGREEMENT

		"5036"	
		5036 Clark St, LLC	
		By: Megan Hill Mitchu	<u>Dated:</u> n, Manager
STATE OF IOWA, _		COUNTY, ss:	
for said State, persona sworn, did say that sh said instrument was si <b>Mitchum</b> , as a Manag	ally appeared Me e is a Manager of igned on behalf o ger acknowledge	gan Hill Mitchum, to me personal f 5036 Clark St, LLC, executing the of 5036 Clark St, LLC, by authorit	e undersigned, a Notary Public in and ly known, who being by me duly he within and foregoing instrument; that y of its Managers; and that Megan Hill hent to be the voluntary act and deed of
		Notary Public in and for	said State

# SEPARATE SIGNATURE PAGE OF KOPRIVA TO ACCESS EASEMENT AGREEMENT

		"Kopriva"	
			Dated:
		Jacob R. Kopriva	
			Dated:
		Holly A. Kopriva	
STATE OF IOWA,		COUNTY, ss:	
State, personally app	peared Jacob R. Ko	, 2023, before me the undersign priva, spouse of Holly A. Kopriva, to foregoing instrument and acknowledge	o me known to be the identical
		Notary Public in and for said	State
STATE OF IOWA,		COUNTY, ss:	
State, personally app	l who executed the	, 2023, before me the undersign priva, spouse of Jacob R. Kopriva, to foregoing instrument and acknowledge	o me known to be the identical
		Notary Public in and for said	State



December 13, 2022

Jake Kopriva 5028 Clark St. Clear Lake, IA 50428

Dear Jake,

Today I inspected the well on your property on Clark St. As you know, once you build, it will be impossible to use a service truck to do pump work accessing from Clark St. I agree that it would be a good idea to get an easement from the neighbors to access the well from their property if necessary. I would also recommend that before you build, you replace the pump, wire, and pipe in the well to reduce the chances that the pump would need to be pulled once the structure is up. Installing a new, lighter pump on flexible pipe would also give the option of pulling the pump by hand if truck access is difficult.

If you have any further questions regarding this issue, please give me a call.

Sincerely,

Mark VanderPloeg North Iowa Water Company Knorr Electric 641-357-3614



# PLANNING AND ZONING

### Cerro Gordo County Courthouse

220 N Washington Ave Mason City, IA 50401-3254 cgcounty.org/planning (641) 421-3075 (641) 421-3110 plz@cgcounty.org

#### SPECIAL EXCEPTION STAFF REPORT

**SUMMARY OF REQUEST** 

Case No.: 22-26 Hearing Date: November 29, 2022

**Staff Contact:** John Robbins, Planning and Zoning Administrator

<u>Applicant</u> <u>Owner</u>

Jacob R. KoprivaJacob R. Koprvia471 North Shore Drive, Unit B1713 Main AvenueClear Lake, IA 50428Clear Lake, IA 50428

**Property Address:** 5028 Clark Street

**<u>Brief Legal Description</u>**: Lot 20, Block 8, Crane and Hills

**Zoning:** R-3 Single Family Residential

#### **Background**

The applicant (Kopriva) proposes to construct a 24'x50' house (See Figures 1 & 2). The property currently has no buildings on it. There was a well house previously that was removed within the last 12 months. There is a well that serves properties as highlighted in the aerial photo with applicable parcels highlighted, titled "Well service properties" (See Figure 3). There is an existing established water line easement for the highlighted properties.

Please note that the front corners of the proposed house as marked by orange flags as seen in the included photos were misplaced approximately 5' closer to the street than the actual proposal. The proposed front building line will be roughly similar to the respective building lines of the adjacent property to the west and the front line of the garage of house to the east—give or take 1'-2' north or south (See Figures 3 & 4).

SPECIAL EXCEPTION REQUEST*			
Structure	Request(s)	Requirement(s)	
House	3' east side yard setback	6' side yard setback (11.6-B)	
	3' west side yard setback	Same	
	20' rear yard setback	30' rear yard setback (11.6-C)	

<sup>\*</sup>See Figures 6-10

#### **FINDINGS OF FACT**

- 1. Jacob R. Kopriva is the owner of the subject property and applicant for the request.
- 2. The property is zoned R-3 Single Family Residential
- 3. The proposed house is 3' from both the east and west side lot lines and 20' from the rear lot line.
- 4. A 6' side yard setback is required in the R-3 District. A 30' rear yard setback is required for a principal building in the R-3 District.
- 5. A variance appeal application was originally filed on September 27, 2022 with the Planning and Zoning Office. Based on needed information prior to being accepted, an amended request was filed for a Special Exception on November 1, 2022 with the Planning and Zoning Office.

#### **ANALYSIS**

The Board of Adjustment is provided the power to grant special exception under Section 24.4(A)(2) of the Zoning Ordinance. The Board may grant special exception to bulk standards of the ordinance if, in its judgement, the standards established in Section 24.4(A)(2)(a) are met. In its review, the Board may attach certain conditions to any special exception granted in order to observe the spirit of the Zoning Ordinance and Comprehensive Plan and mitigate any potential impacts that may directly result from the requested special exception.

#### **Discussion of Standards of Review**

Strict compliance with the standards governing setback, frontage, height, or other bulk provisions of this ordinance would result in a practical difficulty upon the owner of such property and only where such exception does not exceed 50 percent of the particular limitation or number in question.

The proposed house is 3' from both the east and west side lot lines. A 6' side yard setback is required in the R-3 District (See Figures 5-8). The proposed house is 20' from the rear lot line. A 30' rear yard setback is required in the R-3 District (See Figures 9 & 10). In both cases, the proposal is less than 50% of the respective requirements.

The subject lot has a 30' width (See Figure 1). To build within the required side yard setbacks, a house would only be 18'-wide. This would not meet the minimum dimension for a dwelling of 22', which means there is no way to build within the requirements of the ordinance to have a reasonably sized house. There is a clear practical difficulty as a result of the ordinance requirements. The standard appears to be met.

The exception relates entirely to a permitted use (principal, special, or accessory) classified by applicable district regulations, or to a permitted sign or off-street parking or loading areas accessory to such a permitted use.

A single family dwelling is a principal permitted use in the R-3 District. The standard appears to be met.

The practical difficulty is due to circumstances specific to the property and prohibits the use of the subject property in a manner reasonably similar to that of other property in the same district.

As previously described, the width and size of the lot prevents an average-sized house for the neighborhood from being constructed on the property within the requirements of the Zoning Ordinance. A variance or special exception would be necessary to construct any house on the property. The standard appears to be met.

A grant of the special exception applied for, or a lesser relaxation of the restriction than applied for, is reasonably necessary due to practical difficulties related to the land in question and would do substantial justice to an applicant as well as to other property owners in the locality.

The practical difficulty is due to the size of the lot. However, there are some elements to consider in how the request could potentially affect nearby properties in the future.

There is a well located on the north half of the property (See Figure 3). The well services the subject property, the property to the northeast, and a couple properties further north (See "Well Service Properties" map). There is an established waterline agreement between all of the applicable properties. As a result, legal access for any potential future maintenance needed for the well is necessary to ensure water service for the applicable properties. While being a rare occurrence, potential maintenance could possibly need vehicular access with an 8'-10' width.

The property itself creates difficulties for potential access in the event a new house is constructed. There are retaining walls and an approximately 3-4' drop-off along the west and north lot lines that prevent any vehicular access (See Figure 11 & 12). Similarly, a retaining wall runs most of the length of the east side lot line (See Figures 6 & 7). Access to the well from the south will be blocked with the construction of the proposed house.

In regard to potential vehicular access, the aforementioned waterline agreement is between the subject property and the property to the northeast, along with two more properties further north, but this only touches at a singular point with the subject property as marked by the survey stake seen in Figure 13, making legal access for a service trailer or vehicle tenuous at best. There is a narrow, approximately 6'-8' gap that could potentially be modified to be used for service if legal access can be attained for the future (See Figure 13). There is potential to widen the gap with reconstruction of the north retaining wall by moving it further north with fill. However, this would require any service vehicle to cross the adjacent property to the east from the north with which there is no formal access easement agreement in place. While this is a worse case scenario, Kopriva has stated that he is in discussion with the neighbors to the east about a potential agreement. He is also talking with a well service company to assess the actual needs for potential maintenance needs, as the potential need for vehicular access would be the worst-case-scenario, which should be planned for.

Ultimately, the interpretation of "substantial justice" required by the standard is a balance between Kopriva's right to have a reasonable use of his residential property and the impacts to water service for the applicable properties. While the county does not enforce the terms of the easement itself, it is a consideration when granting an exception to the strict setback rules of the Zoning Ordinance. Given the physical characteristics of the property, there is no trade-off that appears to allow a house to be constructed on the property without blocking access from the south or unreasonably encroaching too close to neighboring lot lines.

As a result, in staff's judgement, the right to have a reasonable residential use of the property for the purpose for which it is intended outweighs the well access question to an extent. Kopriva has a constitutional right for at least <u>some</u> use of the property for residential purposes. However, conditions can be attached to any potential approval. This question is discussed further below. The standard appears to be met.

# Such practical difficulties cannot be overcome by any feasible alternative means other than an exception.

There does not appear to be a feasible alternative. The size of the lot prevents any alternative that does not necessitate an exception under the rules of the ordinance. The standard appears to be met.

#### Relief can be granted in a manner that will not alter the essential character of the locality.

The proposed house is in line with the character of the neighborhood. The standard appears to be met.

#### <u>Discussion of Potential Impacts to Immediate Area</u>

There are potentially two main impacts as a result of the proposed house. The first is close encroachment to neighboring property lines. The first standard establishing a minimum of no closer than 50 percent of the applicable setback standard ensures proper separation from the property lines and mitigates encroachment in extreme situations such as this.

As previously discussed, the second major impact is limited access for future well maintenance whenever it may be needed. Kopriva and any future owner of the subject property have a responsibility to ensure the well can be maintained into the future. At the time of this writing, as discussed above, there is tenuous legal access to bring any potential needed maintenance equipment into the property if ever needed, as there is no access easement for any adjacent property including to the east beyond the northeast corner of the property—a single point with the adjacent property to the northeast.

Staff consulted with the North Iowa Water Company, a well servicer based in Clear Lake, to get an idea of what may be needed for potential maintenance. An assessment would be necessary to know the extent of access needs for well maintenance. Not all well maintenance requires vehicular access, but the worse-case-scenario for access needs to be ensured. Equipment needed to service the well, if needed, would require a minimum of 8'-10' of space for access. As of this writing, Kopriva states he has been in contact with a well servicer regarding the well and the adjacent property owner to the east regarding a potential access easement for well maintenance.

At a minimum, a condition should be attached to any approval that makes it Kopriva's responsibility to ensure water access for all properties served by the well and proper maintenance of the well for the future. In staff's opinion, a well assessment should be conducted prior to the issuance of a Zoning Permit and required by a condition with documentation provided to the Planning and Zoning Office as a part of the review. Any needed improvements to the well should also be completed.

#### **Staff Conclusions and Recommendation**

The county does not have the right to force any property owner to enter into an agreement with another, nor can it prevent a reasonable use of a property entirely for which it is intended (i.e. residential use), though reasonable standards, limitations, and conditions can be applied to an approval. The standards for special exception are performance standards applied and adapted to specific requests. In this instance, all of the standards appear to be met, but certain conditions appear to be necessary. Staff recommends approval subject to the conditions below.

#### **BOARD DECISION**

The Board of Adjustment may consider the following alternatives:

#### <u>Alternatives</u>

- 1. Grant the requested special exception subject to any condition as deemed necessary by the Board.
- 2. Grant relief less or different from the requested special exception.
- 3. Deny the requested special exception.

The following motions are provided for the Board's consideration:

#### *Provided motion of approval:*

- I move to adopt the staff report as the Board's findings and to approve the special exception as requested by Jake Kopriva, subject to the following conditions:
  - 1. All construction shall comply with the site plan submitted with the application.
  - 2. No construction shall begin until a Zoning Permit has been issued by the Planning and Zoning Office.
  - 3. A well assessment shall be conducted by a qualified well servicer of the onsite well prior to any Zoning Permit being issued on the property. A copy of the well assessment, report, or other documentation of said assessment shall be provided to the Zoning Administrator prior the issuance of a Zoning Permit. All recommendations for improvements and actions for well maintenance and needed access to the well made by said well servicer shall be completed as necessary. It shall be Kopriva's, and any future owner of the subject property, to ensure water service for all properties served by the well, including needed access and maintenance for the useful life of said well.

#### *Provided motion of denial:*

 I move to adopt the staff report as the Board's findings and to deny the special exception as requested by Jake Kopriva for the following reasons: [STATE REASONS FOR DENIAL]

# **EXHIBITS**

• Exhibit 1: Figures

• Exhibit 2: Special Exception Application

Exhibit 3: Site plan
Exhibit 4: Floor plan
Exhibit 5: Plat of survey

• Exhibit 6: "Well service properties" and waterline map

• Exhibit 7: Aerial photo of site

Figure 1
Looking north at the location of the proposed house



Figure 2
Looking south as the location of the proposed house



Figure 3

Looking at the onsite well located near the end of the property



Figure 4



Figure 5
Looking at the adjacent property to the east



Figure 6



Figure 7
Looking south along the east side lot line



**Figure 8**Looking north along the west side lot line



**Figure 9**Looking south along the west side lot line



Figure 10

Looking west along the rear lot line



Figure 11
Looking at the retain wall along the west lot line



Figure 12
Looking at the retaining wall along the north lot line



Figure 13

Looking east at the potential area where possible vehicular access could practically happen at the northeast corner of the property



# SPECIAL EXCEPTION APPEAL

Tabled for arrended request to November 11/1/22 Date Set for	PPUCATION  THearing 11/29/22	Case Number: 22-LL	
Applicant Name: which R Koprium	Phone: 641 231	1414 E-Mail: _akelc	opiva@zmil
Mailing Address: 471 N Share Or Unit	B Clear Lake IA	Sə428	
Property Owner Name:			
Property Owner Address:			<i>N</i>
Property Description (Not to be used on legal documents):	Parcel # 052330401000	O_ Township CLAKE	
Property Address: 5028 Clark St Clea	w Lake IA 50-128	Zoning: Resident	-(×
Brief Legal Description:  L 20 BLK & CRANE & HILLS 1St /	4DD TO OAKWOO	PARL	
Project Description New home build		Decision Date: 9/0	6/22
Special Exception(s) Requested (As cited on results from de (1) 3ft Setback From West and (2) 20ft Setback From rear (North)  Criteria Justifying Special Exception under Standards for Rev	East busherth live		<u>n)</u>
•	her (Explain)		*************
I, the applicant, being duly sworn, depose and say that I am the own who makes the accompanying application; and that the information with the purposes herein stated and any conditions and/or requirem Board of Adjustment members are also given permission to enter the	ner, or that I am authorized and empo n provided is true and correct and act nents the Board of Adjustment may s	tual construction will proceed in a tipulate. The Planning & Zoning	accordance
Applicant Signature / John Gu	~	Date 10/5/2	2

## **Special Exceptions Appeal**

-Strict compliance with the standards governing setback, frontage, height, or other bulk provisions of this ordinance would result in a practical difficulty upon the owner of such property and only where such exception does not exceed 50 percent of the particular limitation or number in question;

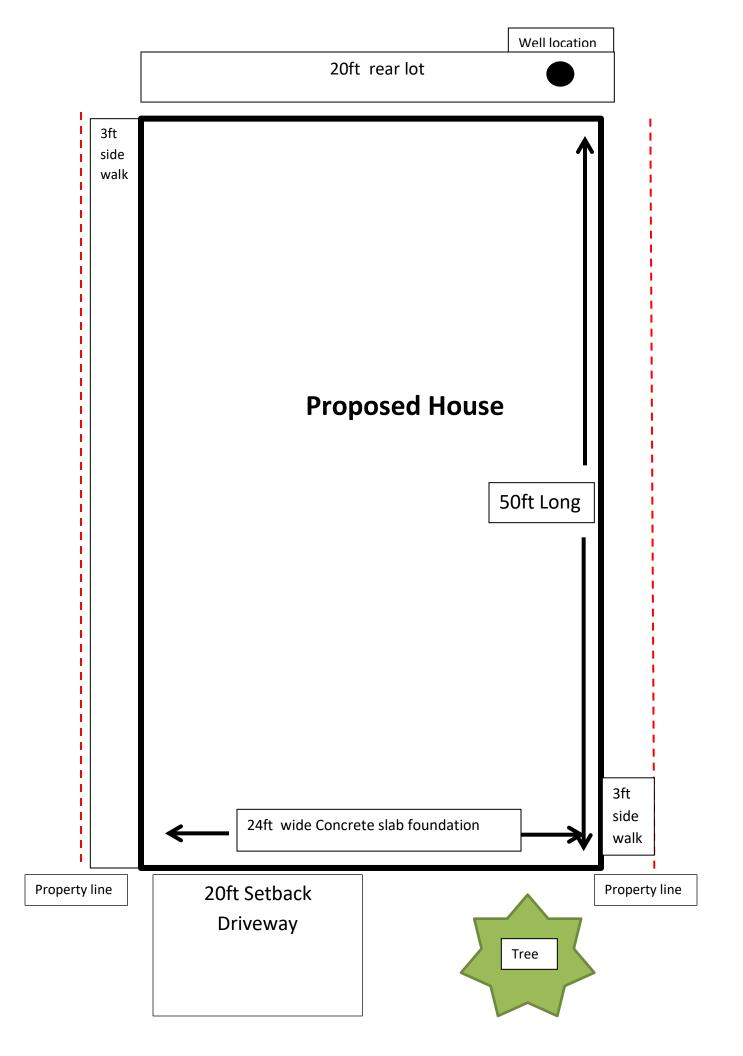
We are asking for a 3ft setback on the side lots. This is 50% of the standard 6ft setback. We are asking for a 20ft setback in the rear of the lot.

-The practical difficulty is due to circumstances specific to the property and prohibits the use of the subject property in a manner reasonably similar to that of other property in the same district. Such circumstance may include: Size and shape of the property;

Due to the narrowness of the lot only being 30ft wide, it makes it difficult to meet minimum build size requirements. By allowing us to build a 24ft wide we can meet those requirements and still have access to maintenance on the well in the back of the lot.

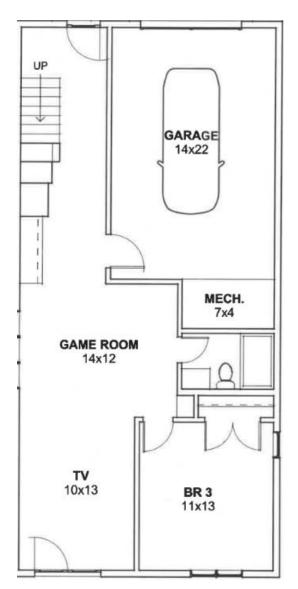
- Relief can be granted in a manner that will not alter the essential character of the locality.

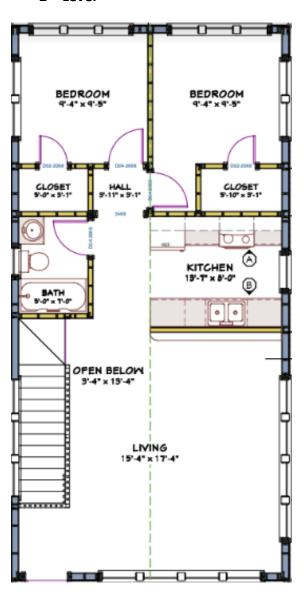
This relief will help allow us to build a quality looking home that fits in with nature of the neighborhood.



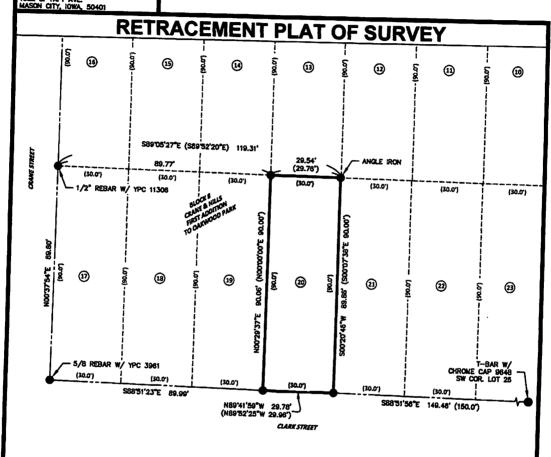
#### **Street Level**

# 2<sup>nd</sup> Level





INDEX LEGEND LOCATION
LOCATION
LOCATION
LOCATION
LOCATION
LOCATION
LOCATION
CRAME & HILLS FIRST ADD. TO
CAKWOOD PARK, AN OFFICIAL PLAT,
NOW INCLUEDE IN AND FORBING A
PART OF CERRO GORDO COUNTY, IOWA
EROPRIETOR JACOB R. KOPRIVA SURVEY REQUESTED BY JACOB KOPRIVA JACOB KOPPAVA
JACOB KOPPAVA
SIRNEYS R. COMPANY
STANY SIRVEY MIG INC.
1822 S. TAFT AVE.
MASON CITY, 10WA, 50401
PHONE: 641-423-7947
BEFURN TO:
B



# **DESCRIPTION OF RECORD DOC.#2022-1113**

LOT TWENTY (20) IN BLOCK 8, CRANE & HILLS FIRST ADDITION TO OAKWOOD PARK, AN OFFICIAL PLAT, NOW INCLUDED IN AND FORMING A PART OF CERRO GORDO COUNTY, IOWA.

#### LEGEND

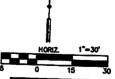
- △ SET SECTION CORNER AS NOTED (P.O.C.) POINT OF COMMENCEMENT
- 0 SET 1/2" REBAR 24" LONG YPC 23709 (P.O.B.) POINT OF BEGINNING
- FOUND 5/8" REBAR W/ YPC ILL. MONUMENT UNLESS NOTED
- FOUND SECTION CORNER AS NOTED
- CUT 'X'

65 LOT NUMBER

(0.00') RECORD MEASUREMENT

SURVEYOR'S NOTES: IGRCS ZONE 2 IS THE BASIS OF BEARING FOR THE PURPOSE OF THIS SURVEY.

DOCUMENTS USED FOR THIS SURVEY PLATS: DOC. #2004-2270, DOC. #2014-4254 DEED: DOC. #2022-1113



DATE SURVEY	Ð	11-1-2	2	
SCALE:		AS SHOWN		
PROJECT NO .:		223	24	
DRAWN BY:		8	VS	
CHECKED BY:		8	VS	
SKEET	1	of	1	



hereby certify that this land surveying document was prepared and the related survey work was performed by me or under my direct personal supervision and that I am a duly licensed Land Surveyor under the control of t



11-14-22 Date

STARK SURVEYING

License number 23709 Sheets covered by this seci: 1 My ilconse renewal date is December 31, 2023

INC.

Well Service properties WILSON AVE LEE ST CLARK ST 



